

IDEAS-QA4EO DOAS-BO: TOWARDS A NEW FRM4DOAS SITE IN THE PO VALLEY

Elisa Castelli¹*, Paolo Pettinari^{1,3}, Enzo Papandrea¹, Paolo Cristofanelli¹, Maurizio Busetto¹, Cosimo Fratticioli^{1,}

Massimo Valeri²

¹ Istituto di Scienze dell'Atmosfera e del Clima (ISAC-CNR), Via Piero Gobetti, 101, 40129, Bologna,



² SERCO Italia S.p.A., Via Sciadonna 24, 00044 Frascati (RM),

³ Dipartimento di Fisica dell'Atmosfera, Università di Bologna

* Corresponding author. Tel: +39 051 6398040, E-mail: e.castelli@isac.cnr.it



Abstract: Pollutant gases information can be retrieved from ground-based and UV spectra, exploiting the Differential Optical Absorption Spectroscopy (DOAS) technique. The validation of the satellite NO2 tropospheric column shows the particular importance that should be given to measurements acquired in polluted regions.

The Po Valley (Italy) is one of these regions. Despite this, an instrument compliant with the Fiducial Reference Measurements for Ground-Based DOAS (FRM4DOAS) standards is not yet present in Po Valley. Hence, the purpose of the DOAS-BO WPs within the IDEAS-QA4EO ESA project is to make a step to close this gap.

The objectives of the IDEAS-QA4EO DOAS-BO WPs are to demonstrate the importance of the PO Valley, re-enforce the Italian know-how on Multi-Axis (MAX)-DOAS technique and go towards the provision of standardized data for validation networks.

This work was carried out in the frame of the Instrument Data quality Evaluation and Assessment Service - Quality Evaluation and Assessment Service - Quality Evaluation (IDEAS-QA4EO) contract funded by ESA-ESRIN (n. 4000128960/19/I-NS).

1) Assessing the performances of an existing MAX-DOAS spectrometer (TROPOGAS) vs FRM4DOAS requirements

2) Bologna measurement campaign : TROPOGAS synergies with in-situ and

satellite data

Instrumental guidelines		
At least one O4 band covered well	V	A custom MAX-DOAS system is
Quartz fiber for removal of polarization features	V	deployed on the roof of ISAC-CNR Bologna premises since 2018. This
Optical low pass filter for straylight removal in UV	V	system is named TROPOGAS (Fig.1).
Proper time information	V	The first stap of the project was the
Spectral resolution better than 0.8 nm (UV) and 1.5 (visible)	V	The first step of the project was the assessment of TROPOGAS
FOV better than 1.5° in vertical direction	X	performances and the development
Operational guidelines		of a new measurement strategy in
SZA range up to 85° for MAX-DOAS and up to 94° for zenith-sky observations	V	light of the FRM4DOAS network requirements.
Zenith-sky observations at least every 30 minutes during MAX-DOAS observations	V	
At least one zenith-sky measurement per degree SZA at twilight	V	In Table 1 , the compliances of TROPOGAS to FRM4DOAS standards
At least 1°, 2°, 3°, 5°, 10°, 30° elevations in scan	V	are reported. The only criteria that is not met is the FOV aperture (about
Horizon scan on a regular basis	V	3° for TROPOGAS).
Dark signal must be measured at least daily	V	
The slit function must be measured on a regular basis (daily if possible)	V	
Data processing guidelines		Table I:
Apply dark signal correction	V	TROPOGAS

The FRM4DOAS compliant measurement strategy found during the first part of the project was adopted for the TROPOGAS measurements campaign in Bologna. The campaign started in late April 2021 and ended at the beginning of June 2021. TROPOGAS data were analyzed using the QDOAS software (https://uv-vis.aeronomie.be/software/QDOAS/, see Table 2 for analysis set-up).

Campaign results exploited satellite and in-situ synergies. A chemiluminescent analyzer equipped with photolytic converter and with an implemented correction algorithm for ozone interferences along the sampling line was used (Fig. 2). NO₂ from this analyzer at surface (in-situ, blue in Fig. 3) were compared with surface data retrieved with a prototypal raw (no aerosol retrieval performed) algorithm for MAX-DOAS measurements analysis (red in Fig. 3).

Sentinel-5P TROPOMI NO2 total columns were compared with NO₂ total columns from TROPOGAS. Daily averages from groundand satellite-based measurements are reported in Fig. 4. A general good agreement is found.

TROPOMI qual > 0.8

ROPOMI qual < 0.5

TROPOMI 0.5 < qual < 0.8

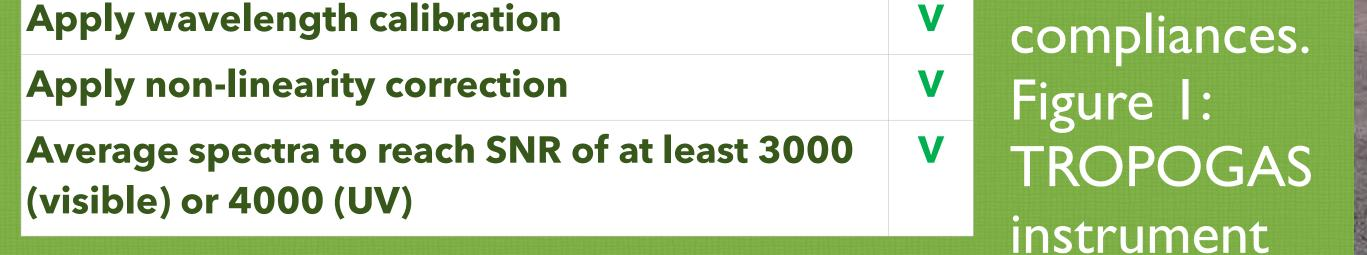
TROPOMI (TOTAL)

20	TELEDYNE SI	Inface vs TROPOG	AS SUITACE MAX	-DOAS [ppb]
10 - 4 				
0 28 Moy	29 May	30 May	31 May	1 Jun

Figure 2: NO_x chemiluminescent analyzer Figure 3:TROPOGAS vs in-situ NO₂ at surface Figure 4: TROPOGAS vs TROPOMI NO₂ Total columns

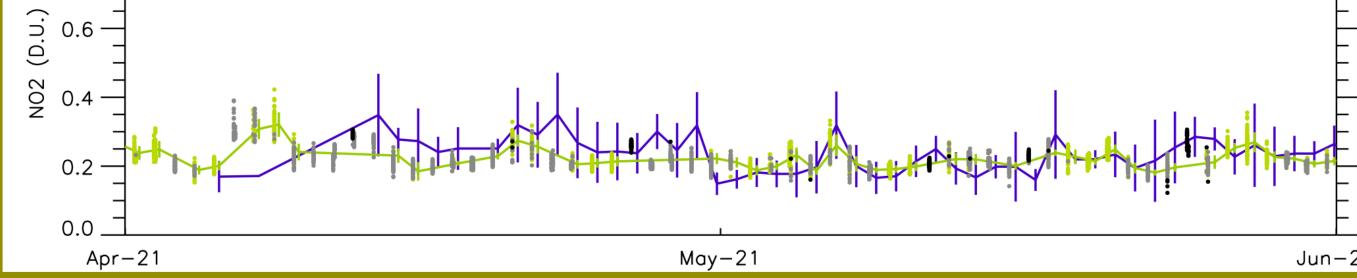
Table 2: QDOAS settings for TROPOGAS data analysis (Bologna) campaign **Wavelength** 460-490 nm range

lange								
Polynomial	Order 3							
Offset	Constant							
Cross sections:								
• NO ₂ (220 K)	Vandaele et al 1996 with I0 correction (10E+17)							
• NO ₂ (298 K)	Subtracted Vandaele et al 1996 with I0 correction (10E+17)							
• O ₃ (223 K)	Bogumil et al 2003 with I0 correction (10E+20)							
• O ₃ (293 K)	Subtracted Bogumil et al 2003 with I0 correction (10E+20)							





0.8 -



Hermans et al 1999 O₄ (293 K) • Ring Generated according to Chance and Spurr 1997, using the solar atlas (Chance and Kuruck 2010)

3) A new MAX-DOAS System (SKYSPEC-2D) : Bologna inter-comparison campaign with TROPOGAS

During the project, the ISAC-CNR institute acquired, in the frame of the national founded project "Programma biennale degli investimenti del CNR", two new MAX-DOAS systems. One has as final collocation, the "Giorgio Fea" observatory in San Pietro Capofiume (BO), in the Po Valley. This instrument, is a SkySpec-2D-210 system by Airyx. These type of instruments were used in the frame of FRM4DOAS inter calibration campaigns among the reference MAX-DOAS instruments. Due to its compliances to FRM4DOAS standards and higher portability, we chose to use the SkySpec-2D system for the inter-comparison campaign at BAQUNIN foreseen for the last part of the project.

An inter comparison campaign was held in Bologna on the roof of ISAC-CNR building from 4th August to 2nd September 2021 (**Fig. 5**) with Skyspec-2D and TROPOGAS.

Results of the comparisons of NO₂ VCDs from zenith measurements for single days and averaged over the whole campaign are reported in Fig. 6 and Fig. 7 (SkySpec-2D in blue, TROPOGAS in red, error bars = retrieval errors in Fig.6, STD in Fig.7). On daily plots, NO₂ VCDs from TROPOMI (green) and OMI (black) are also reported.

Good agreement, both in terms of absolute values and consistent behavior, is observed despite the differences in instruments design. This can be noticed also from the scatter plot in Fig. 8 (correlation 0.8, BIAS 3.9+/-18%)

Figure	$\mathbf{R}(0)$		Δ	<u> </u>				
					1e16	NO2 VCDs	1e16	NO2 V

4) **BAQUNIN** inter-comparison campaign: SKYSPEC-2D and Pandora

The SkySpec-2D took part in the inter-comparison campaign at BAQUNIN from the 6th to the 21st of September 2021. The instrument was placed on the roof of the "La Sapienza" University in Rome (Fig. 9). During this period, the QUATRAM3 (QUAlity and TRaceabiliy of Atmospheric aerosol Measurements) campaign was also ongoing in the same place.

The SkySpec-2D NO₂ VCDs have been compared with similar products retrieved using the Pandora #117 and the Sentinel-5P TROPOMI observations. Preliminary results of the inter-comparison are shown in Fig. 10.

9

A general good agreement can be observed, TROPOMI has a bias of -17% with respect to SkySpec-2D and of -30% with respect to Pandora#117.



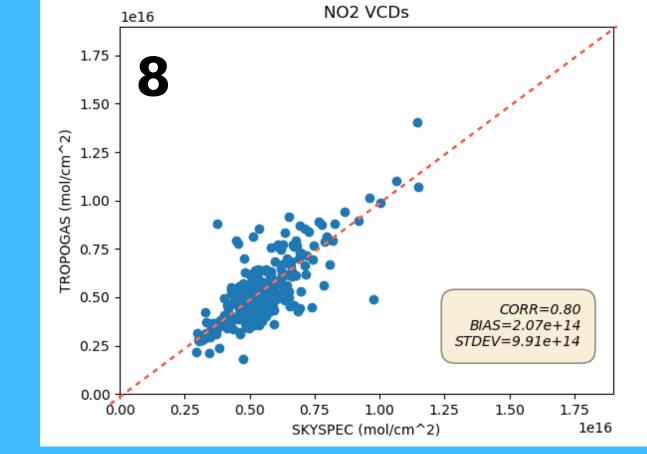


Figure 8: TROPOGAS vs SKYSPEC-2D NO₂ zenith VCDs scatter plot

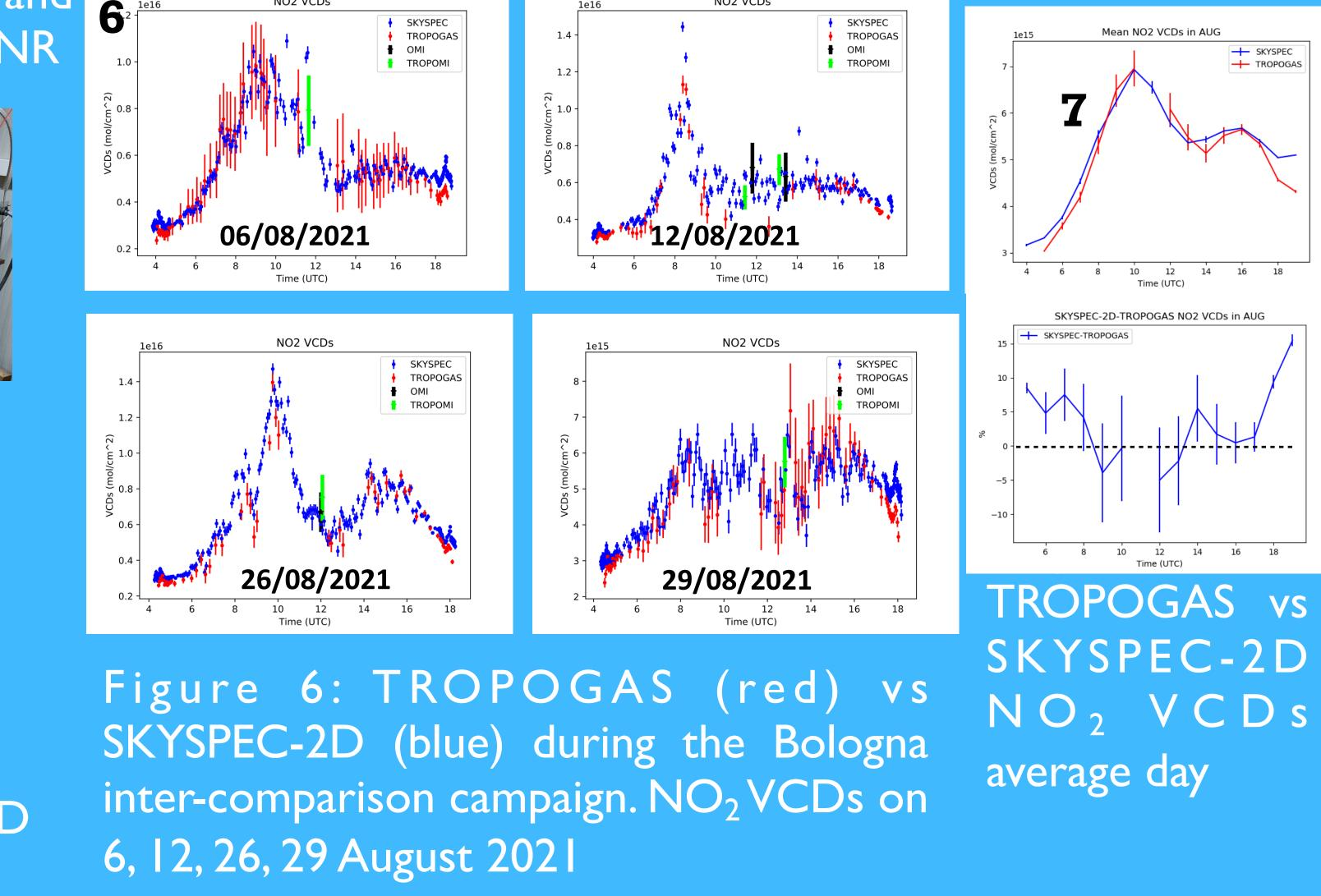
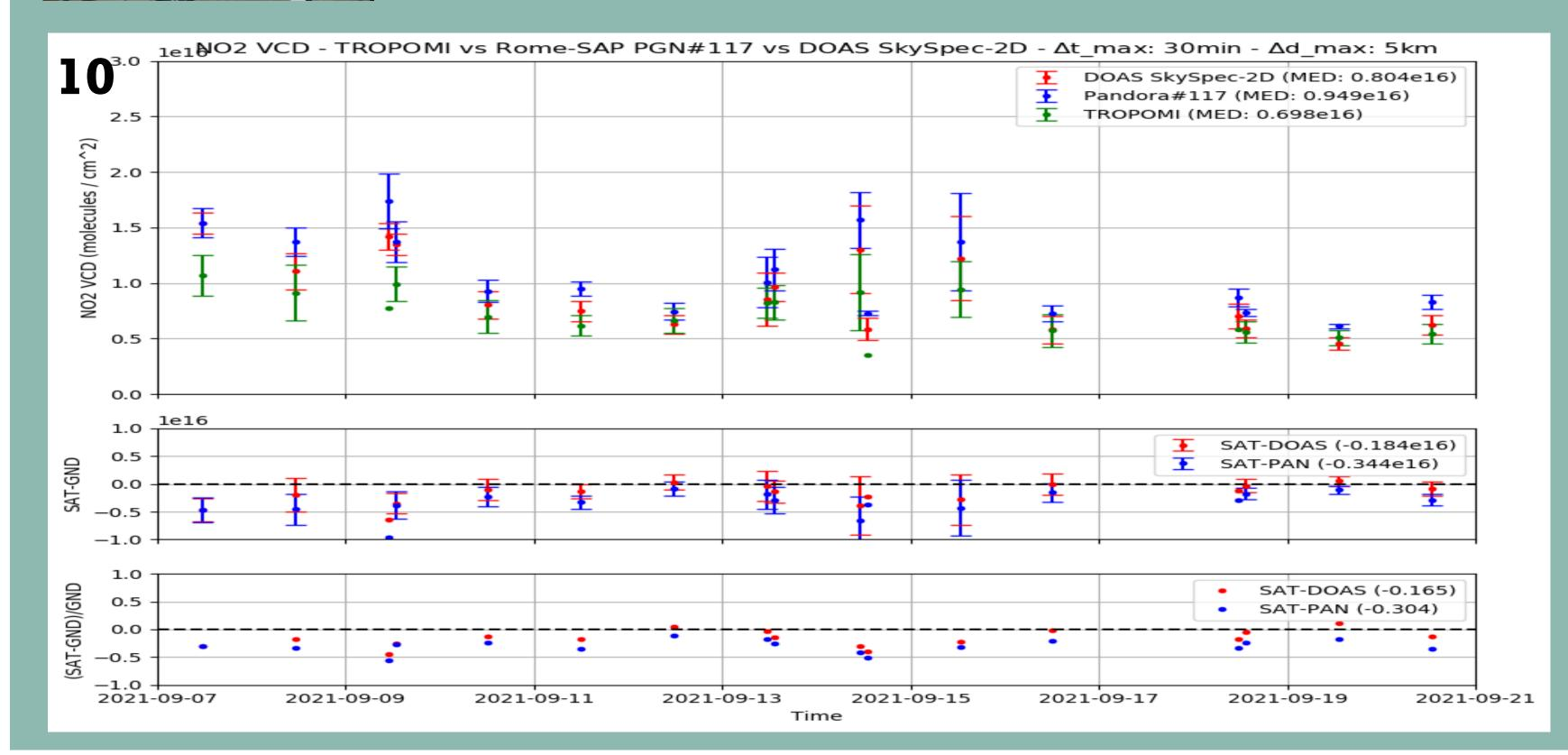




Figure 9: SKYSPEC-2D at BAQUNIN Figure 10: SKYSPEC-2D vs Pandora and TROPOMI NO₂VCDs



Conclusions

During the IDEAS-QA4EO DOAS-BO WPs, we make a step towards the closure of the gap of MAX-DOAS measurements in the Po valley:

1) We assess the performances of TROPOGAS in Bologna and make its measurement configuration compliant with FRM4DOAS requirements

2) After the acquisition of a new fully FRM4DOAS compliant MAX-DOAS system, we compare its performances with TROPOMI, TROPOGAS, in Bologna, and Pandora, in BAQUNIN

3) The new system is now placed in the "Giorgio Fea" meteorological station (St. Pietro Capofiume), ensuring two MAX-DOAS systems operating in the Po Valley (with verified performances)